# Redistricting Cleveland Wards in 2024

#### New wards will soon be adopted by City Council

# The number of wards will change from 17 to 15 for the November 2025 General Election

#### **Timeline**

Sunday, November 3 at 11:59 pm.

- deadline to submit plans and comments

Before April 1, 2025 – Council approves a ward plan

November 2025 – Election for new Council wards

January 2026 - New Council starts work

### Community Input

#### How can you participate?

- 1. Attend one or more of the 3 community meetings
- 2. Create a citywide plan using Dave's Redistricting App (DRA)
- 3. Provide the Dave's results and other input by sending them to: <a href="maps@clevelandcitycouncil.org">maps@clevelandcitycouncil.org</a>.

### Why change from current 17 wards to 15 wards?

**Census Population** 

2010: 396,815

2020: 372,624

**Change** 

- 24,191

Loss of **6.1%** 

#### **The Cleveland City Charter: Section 25**

"The <u>number of wards</u> shall be an odd number between a maximum of 25 wards and a minimum of 11 wards using the <u>following table that reflects a ratio of one ward for every 25,000 people</u> based on the estimated population figures:"

If the City's population is:	The City shall be divided into the following number of wards:
More than 575,000	25
575,000 or less but more than 525,000	23
525,000 or less but more than 475,000	21
475,000 or less but more than 425,000	19
425,000 or less but more than 375,000	17
375,000 or less but more than 325,000	15
325,000 or less but more than 275,000	13
275,000 or less	11

"The wards so formed shall be...

nearly equal in population ...

composed of contiguous and compact territory,

and bound by natural boundaries and street lines."

### **General Redistricting Criteria**

Population Equality - One person, one vote

+ or – 5% of the mean ward population

Spatial Contiguity (no separate pieces)

Compactness

Communities of Interest

Voting Rights Act (VRA)



### **Population**

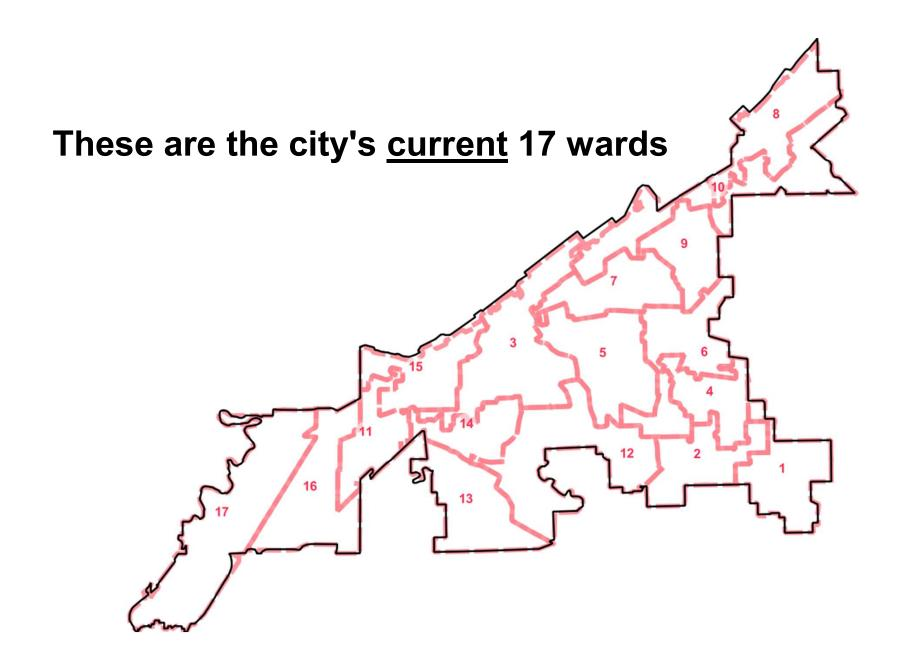
#### **Current 17 Wards**

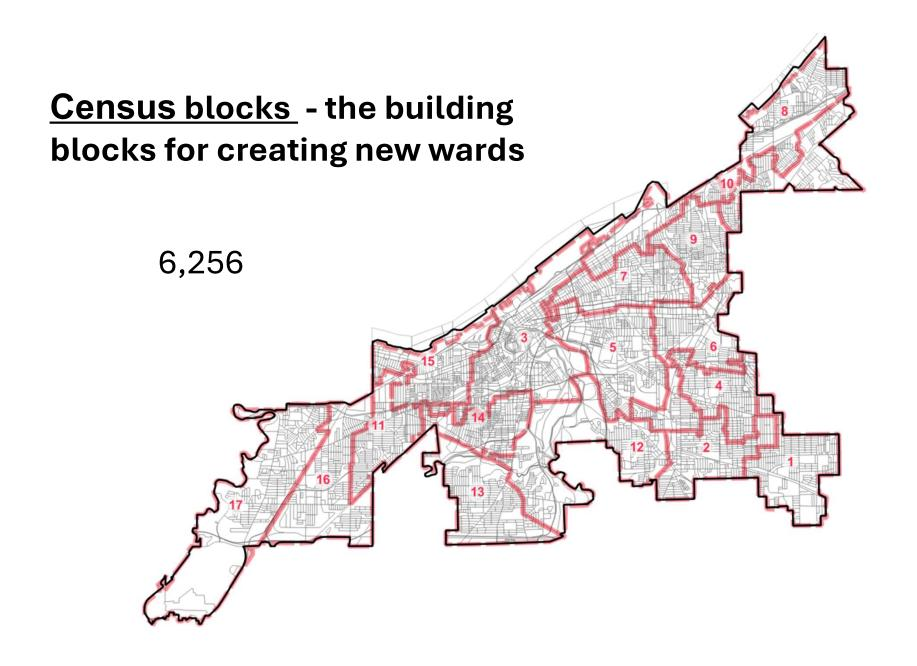
17 Wards		
Average	21,919	
5% high	23,015	
5% low	20,823	

15 Wards			
Average	24,842		
5% high	26,084		
5% low	23,600		

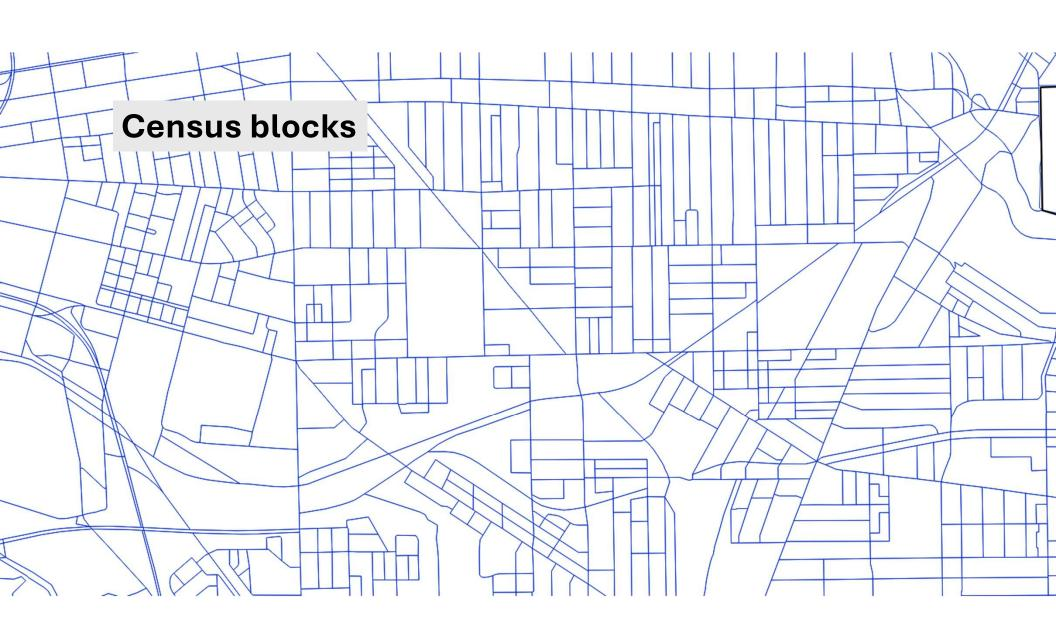
	Population	Deviation from	Over / Under
Ward	2020	average	range
1	20,725	-1,194	under
2	18,873	-3,046	under
3	27,133	5,214	over
4	18,258	-3,661	under
5	21,552	-367	ОК
6	20,590	-1,329	under
7	19,589	-2,330	under
8	20,354	-1,565	under
9	19,531	-2,388	under
10	18,734	-3,185	under
11	25,349	3,430	over
12	22,436	517	ОК
13	24,735	2,816	over
14	22,334	415	ОК
15	23,977	2,058	over
16	24,868	2,949	over
17	23,586	1,667	over
Cleveland	372,624	(0)	

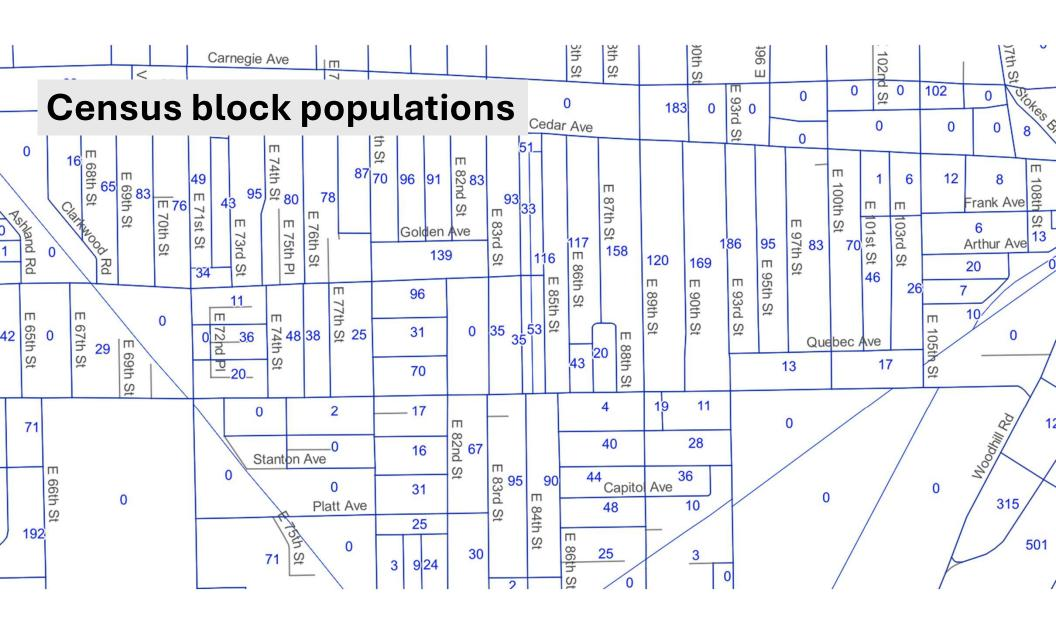
# Population Data and Census Geography











# Questions